
Stoltz Bluff Sediment Remediation – Sept. 2017 Maintenance Project



Stoltz Sediment Containment Overwhelmed by Major Debris Torrent from 'Clearwater' Creek Gully (late March 2017)



Rest of Sediment Containment Pond Network at Capacity April 2017



Cowichan Partners Rally to Investigate Major New Slope Failure and Identify 'Emergency' Mitigation Options







Fisheries and Oceans Canada Pêches et Océans Canada



British Columbia Conservation Foundation





McQuarrie Geotechnical Consultants Ltd. – Slope Hazard Assessment and 2017 Work Plan for Stoltz Bluff Maintenance & Mitigation

STOLTZ BLUFF SLOPE HAZARD ASSESSMENT

Prepared by:

McQuarrie Geotechnical Consultants Ltd.

For

BC Conservation Foundation & Cowichan Watershed Board

> July 26, 2017 Project #17-4

Prepared by:



E.J. McQuarrie, P.Eng. Senior Geotechnical Enginee

McQuarrie Geotechnical Consultants Ltd.		Victoria, BC V8Y 1B5	4604 Cliffwood Place Victoria, BC V8Y 1B5 Phone: (778) 433-3964	
STOLTZ BLUFF SLOPE HAZARD ASSESSMENT			MEMORANDUM	
TO: ATTN: SUBJECT:	BC Conservation Foundation James Craig 2017 WORK PLAN	DATE: FILE: COPIES:	September 12, 2017 17-4 Cowichan Watershed Board DFO	

BACKGROUND

The report by McQuarrie Geotechnical Consultants Ltd dated July 26, 2017 outlined general measures to mitigate the landslide and sedimentation hazards affecting the river. Further field work was conducted on August 29, 2017 and a more detailed work plan for September 2017 is attached along with figures and cross-sections.

The work is focused on the gully of Clearwater Creek, which has become the main sediment source in this reach of the river. The gully banks are severely over-steepened, highly unstable, and cannot be stabilized. Instead, the objective of mitigation is to reduce down-cutting along the base of the gully and to reconstruct some capacity within the sediment basins at the mouth of the gully so as to reduce the amount of sediment reaching the river. The gully should be re-assessed each spring and the mitigation measures revised and repeated accordingly each summer for several years until the amount of debris and sediment reduces.

The bluffs are expected to continue to fail with almost constant raveling and larger failures during the wetter months. The August field assessment confirmed that a significant proportion of the creek flow is due to groundwater discharge in the headwalls of this gully. Further mitigation beyond the seasonal work described in this work plan must involve a detailed study of the upslope groundwater regime.

2. RECOMMENDED MEASURES

The existing site features are shown on the Location Map, attached as Figure 1 while Figure 2 illustrates the recommended mitigation measures. These measures vary along the gully in accordance with a series of stations staked in the field. Cross-sections are shown through each station in Figures 3A to 3C, illustrating the recommended measures.

The stations are marked from upstream to downstream for clarity but the sequence of the work should begin at the downstream end, as explained in the work plan.

Please contact me if you have any questions.



Attachments: Figures 1 through 5 For Unstable Clearwater Creek Gully – Must first stabilize creek bed elevation <u>as</u> <u>exists now</u> to avoid future erosion/down-cutting – requires minimal excavation and installation of log check dams for future gradient control

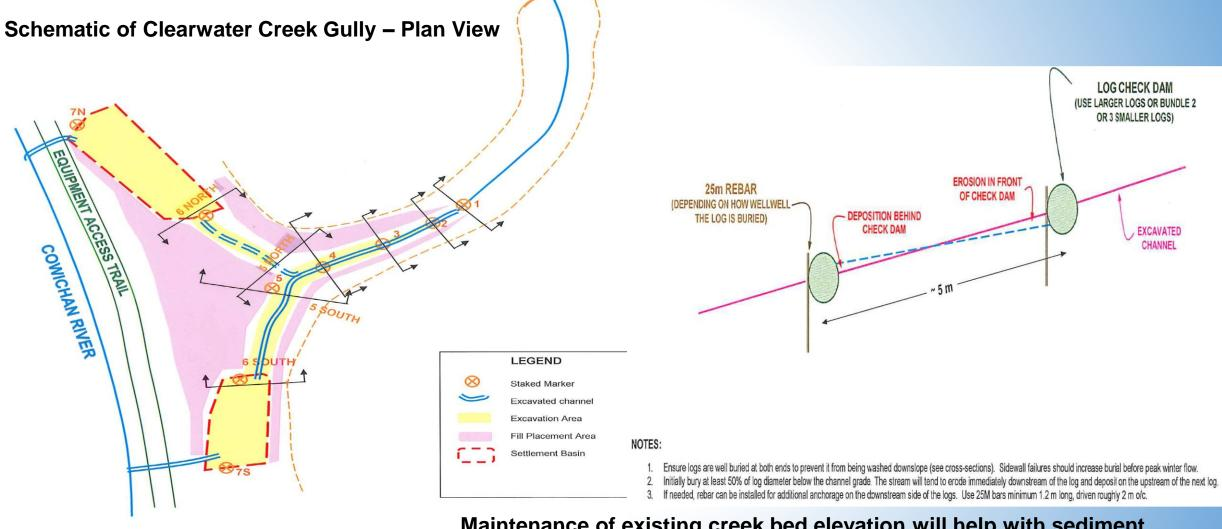




FIGURE 2. MITIGATION PLAN MAP


Scale 1:1.000

Maintenance of existing creek bed elevation will help with sediment retention and gradual 'shallowing' of gradient for increased channel resilience With Sept. 22/17 Announcement of Successful Cowichan Tribes CRF Proposal – Work Begins at Stoltz Bluff on Sept. 26th (supervised by BCCF)











Adding additional height to sediment containment berms



Clearwater Creek Running 'Silty' Even Before Start of Work On-Site (e.g., small gully headwall failure observed/video-recorded by BCCF on Sept 28th)



Clearwater Creek Flows Through 'Drain' in Stoltz Bluff Access Road (upstream of Cowichan River)





Raised elevation of containment berm



Partially excavated sediment retention pond





Excavating accumulated sediment and preparing route for overflow channel from Clearwater Creek

Maintenance will continue in the week of October 2nd!





