



COWICHAN WATERSHED VIRTUAL TOUR

February 3, 2010




Lake Cowichan what do you know about it?
















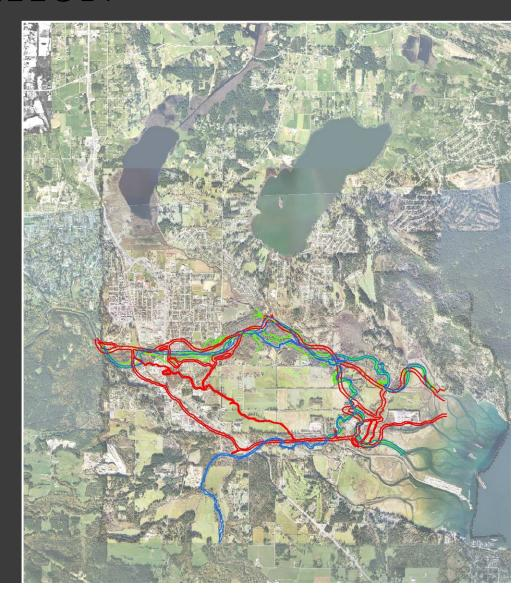


BIOPHYSICAL SETTING: ACTIVE CHANNEL MIGRATION

 Significant channel erosion and migration

Channel Development





MAPPING AND MODELING: KEY RESULTS FLOOD HAZARD MAPPING

 Map showing expected depth of water across floodplain















